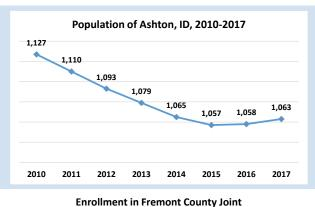
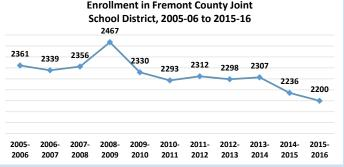
ASHTON, IDAHO COMMUNITY PROFILE



POPULATION

	Ashton City	Fremont County
Total population		
2017, number	1,063	13,094
2010, number	1,127	13,242
Change 2010-2017, percent	-5.7	-1.1
Components of population change, 2010-2016		
Net migration change (in-migrants minus out-migrants)		
Number		-773
Percent		-5.8
Natural change (births minus deaths)		
Number		614
Percent		4.6
Population by race, 2012-2016 average, percent of total		
White	91	94
American Indian or Alaskan Native	0	0
Other	9	6
Population by ethnicity, 2012-2016 average, percent of total		
Non-Hispanic	73	88
Hispanic	27	12
Population by age group, 2012-2016 average, percent of total		
Under age 18	30	28
Age 18-64	52	56
Age 65 and older	19	16
Median age, 2012-2016 average, years	37.3	36.9

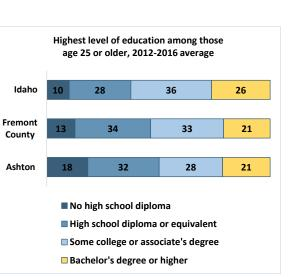




SOURCES: US Census Bureau, US Department of Education

SOCIAL CHARACTERISTICS

	Ashton City	Fremont County	Idaho State
Income			
Per capita income, 2012-2016 average, dollars	18,851	21,196	24,280
Median household income, 2012-2016 average, dollars	38,869	49,973	49,174
Poverty			
Overall poverty, 2012-2016 average			
Number	295	1,475	244,585
Rate, percent	29.2	12.0	15.2
Children living in poverty, 2012-2016 average			
Number	146	595	80,844
Rate, percent	47.4	17.3	19.0
Food insecurity			
Overall rate, 2015, percent		10.9	13.2
Rate among children, 2015, percent		15.7	16.7



SOURCES: US Census Bureau, Feeding America

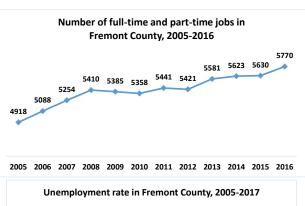


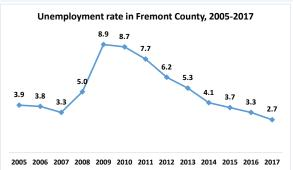


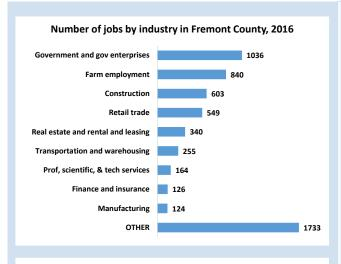


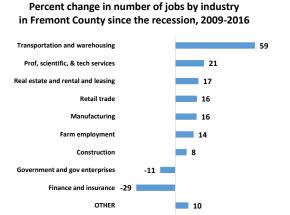
ECONOMIC CHARACTERISTICS

	Ashton City	Fremont County
Full- and part-time jobs	City	Country
Total number, 2016		5,770
Total number, 2011		5,441
Total number, 2006		5,088
Change, 2011-2016, percent		6.0
Change, 2006-2011, percent		6.9
Employment characteristics		
Labor force participation rate, 2012-2016 average, percent	58.0	56.8
Unemployment rate, 2012-2016 average, percent	3.4	5.2
Self-employment rate, 2016, percent		43.1
Average annual pay, 2017, dollars		33,525
Business establishments with paid employees, by size, 2015		
All establishments, number		285
Establishments with 1-4 paid employees, number		194
Establishments with 5-9 paid employees, number		51
Establishments with 10-19 paid employees, number		24
Establishments with 20-49 paid employees, number		13
Establishments with 50 or more paid employees, number		3

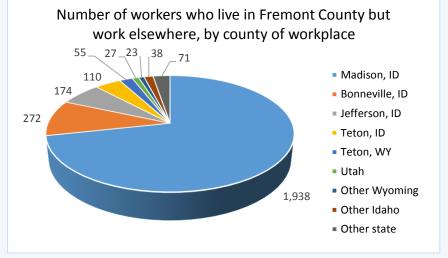


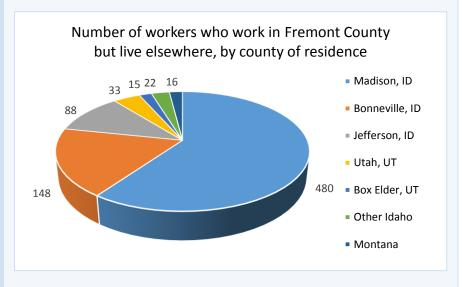






NOTE: "Other" industries include forestry, fishing, and related activities; mining, quarrying, and oil and gas extraction; utilities; wholesale trade; information; management of companies and enterprises; administrative and support and waste management and remediation services; educational services; health care and social assistance; arts, entertainment, and recreation; accommodation and food services; and other services.





HOUSING CHARACTERISTICS

	Ashton City	Fremont County		
Total housing units, 2012-2016 average				
Number of housing units	458	8,653		
Housing tenure, 2012-2016 average, percent of housing units				
Owner-occupied units	71	81		
Renter-occupied units	29	19		
Housing type, 2012-2016 average, percent of housing units				
1 unit, attached or detached	83	83		
2-4 units	2	4		
5 or more units	0	1		
Mobile home, boat, RV, van, etc.	15	12		
Housing affordability, 2012-2016 average				
Households spending 30% or more of income on housing costs				
Owner-occupied units, percent	17	21		
Renter-occupied units, percent	66	38		



SOURCES: US Census Bureau

RESOURCES

Headwaters Economics, Economic Profile System https://headwaterseconomics.org/tools/economic-profile-system/

- Ashton City Demographics
- Fremont County Multiple topics
 - Demographics
 - Socioeconomic measures
 - · Agriculture, timber, and mining, including oil & gas
 - · Services and tourism
 - Government
 - Non-labor income
 - Public land amenities
 - Federal land payments
 - · Wildland urban interface

PROJECT PARTNERS

THE RESERVE THE PARTY OF THE PA

University of Idaho Idaho Rural Partnership

CONTACT INFORMATION

Jon Barrett

Jon.Barrett@irp.ldaho.gov http://medamembers.org/meda http://irp.ldaho.gov